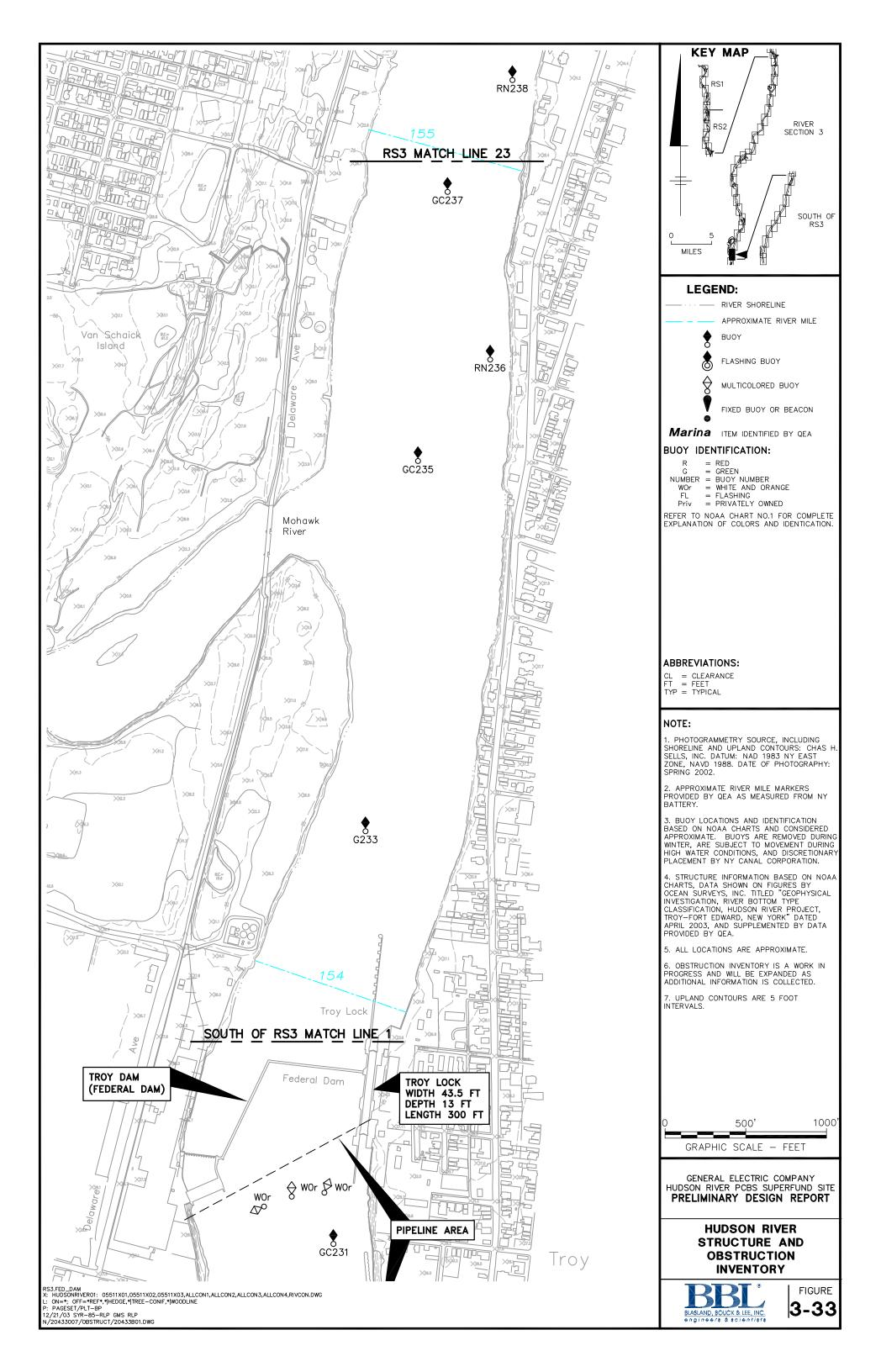
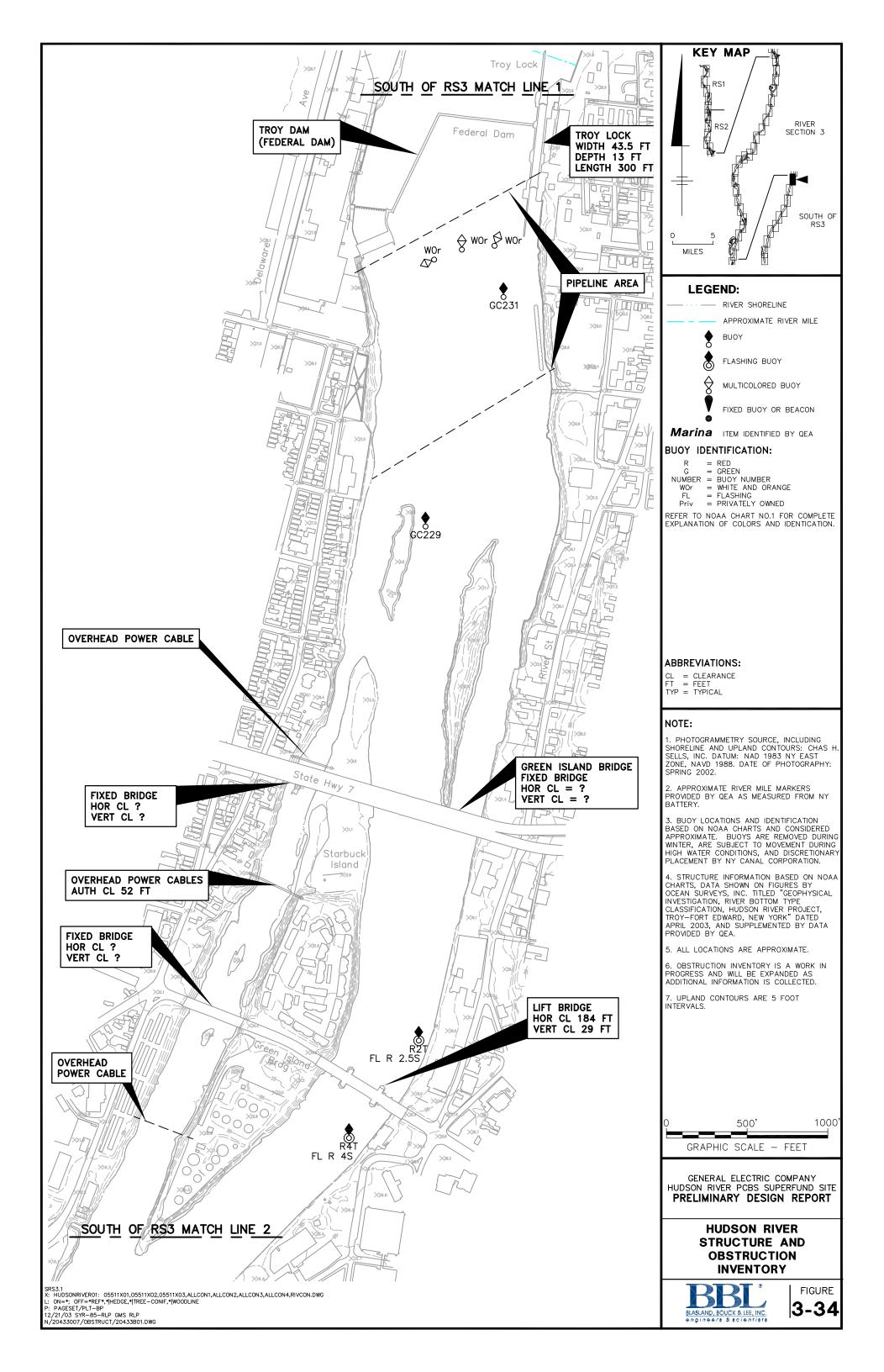
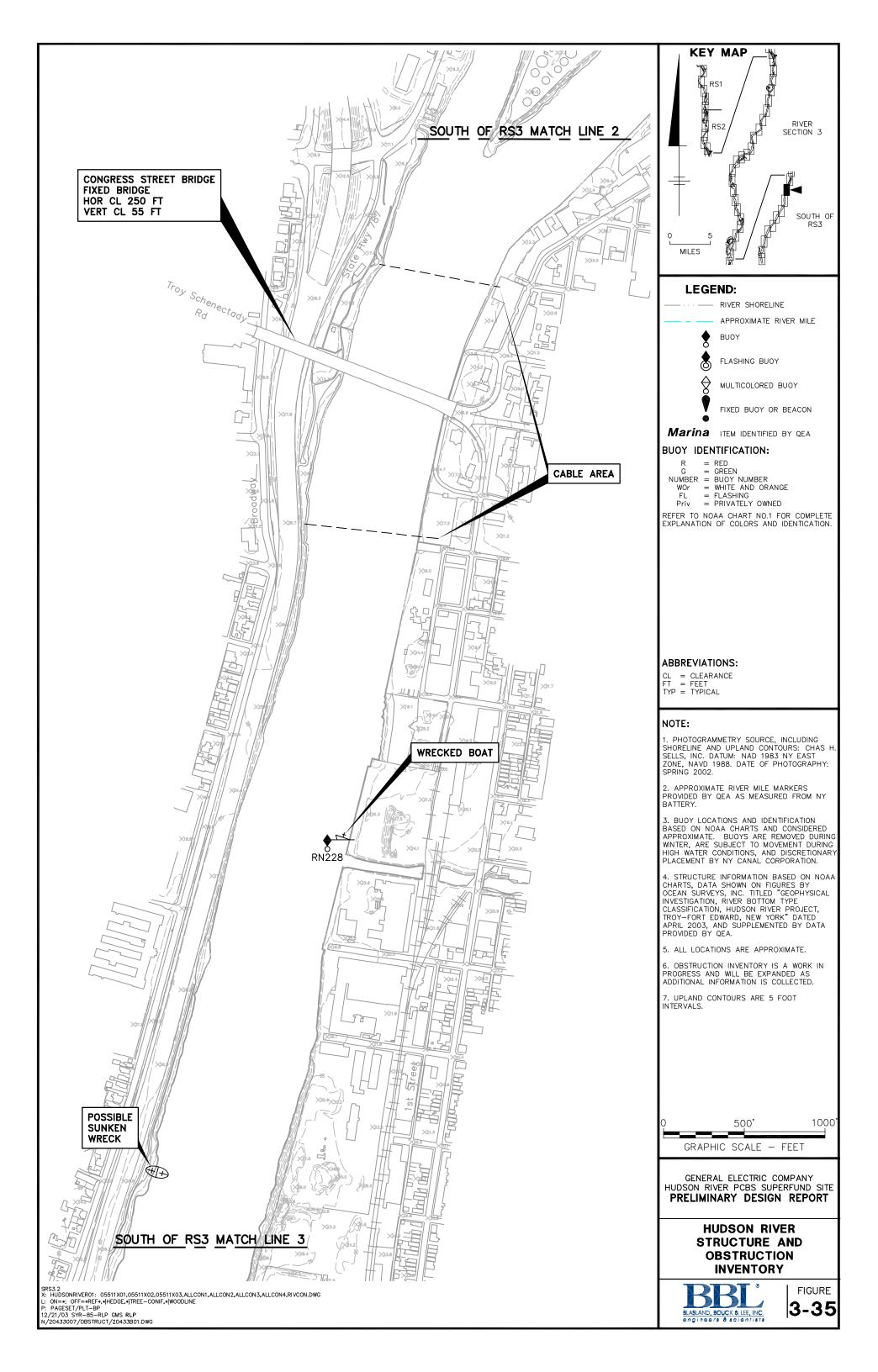
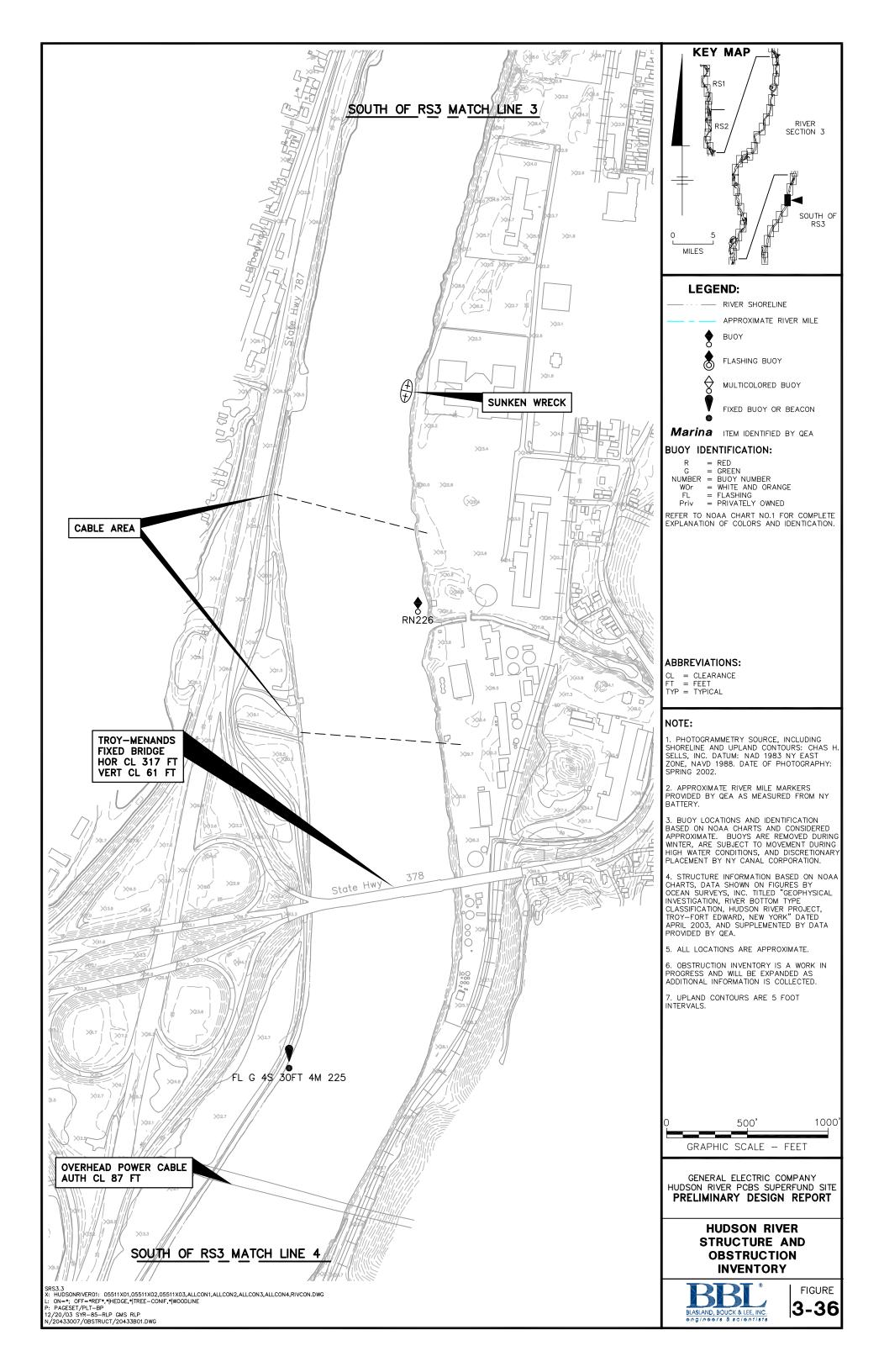
Figures

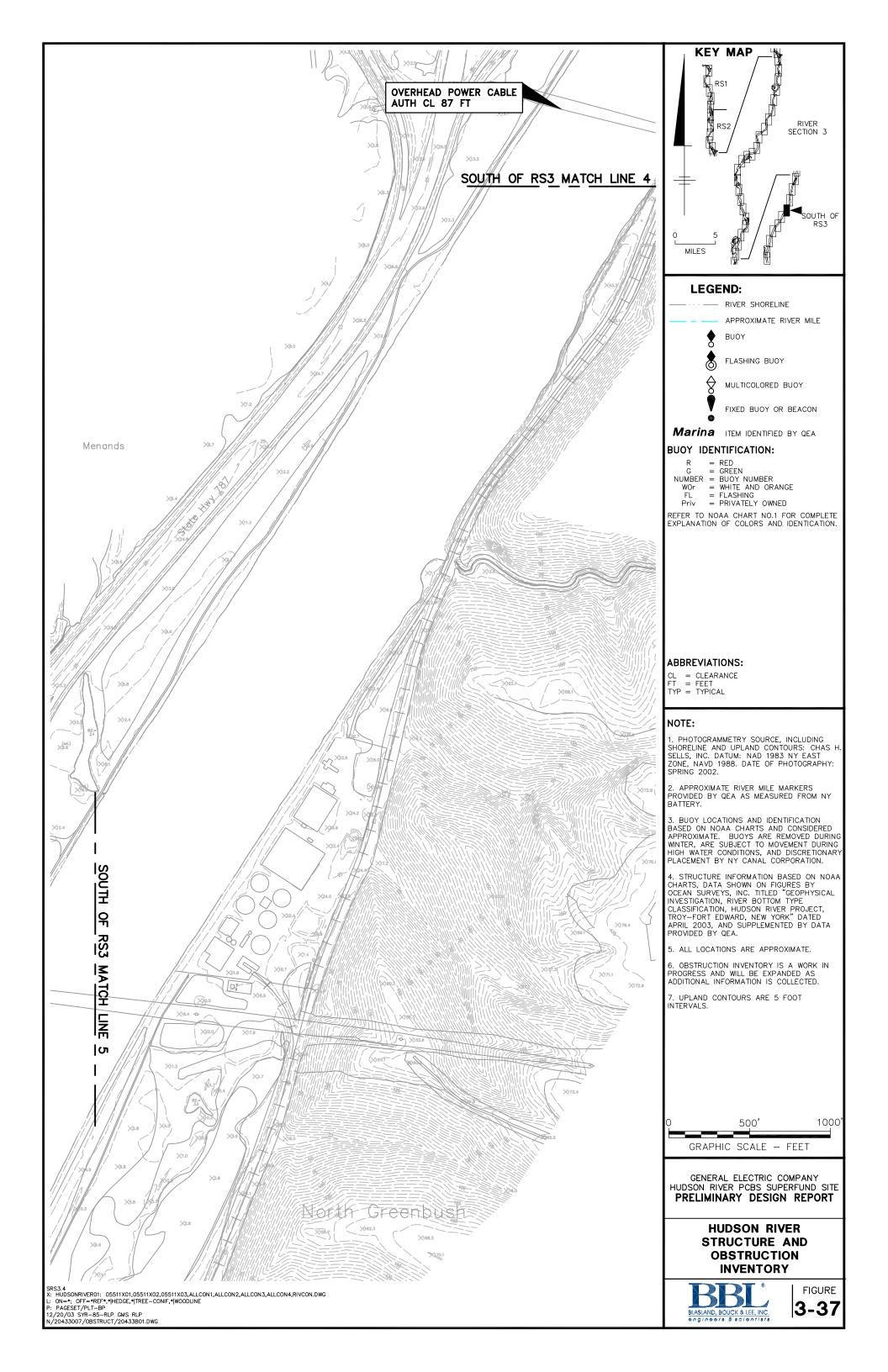


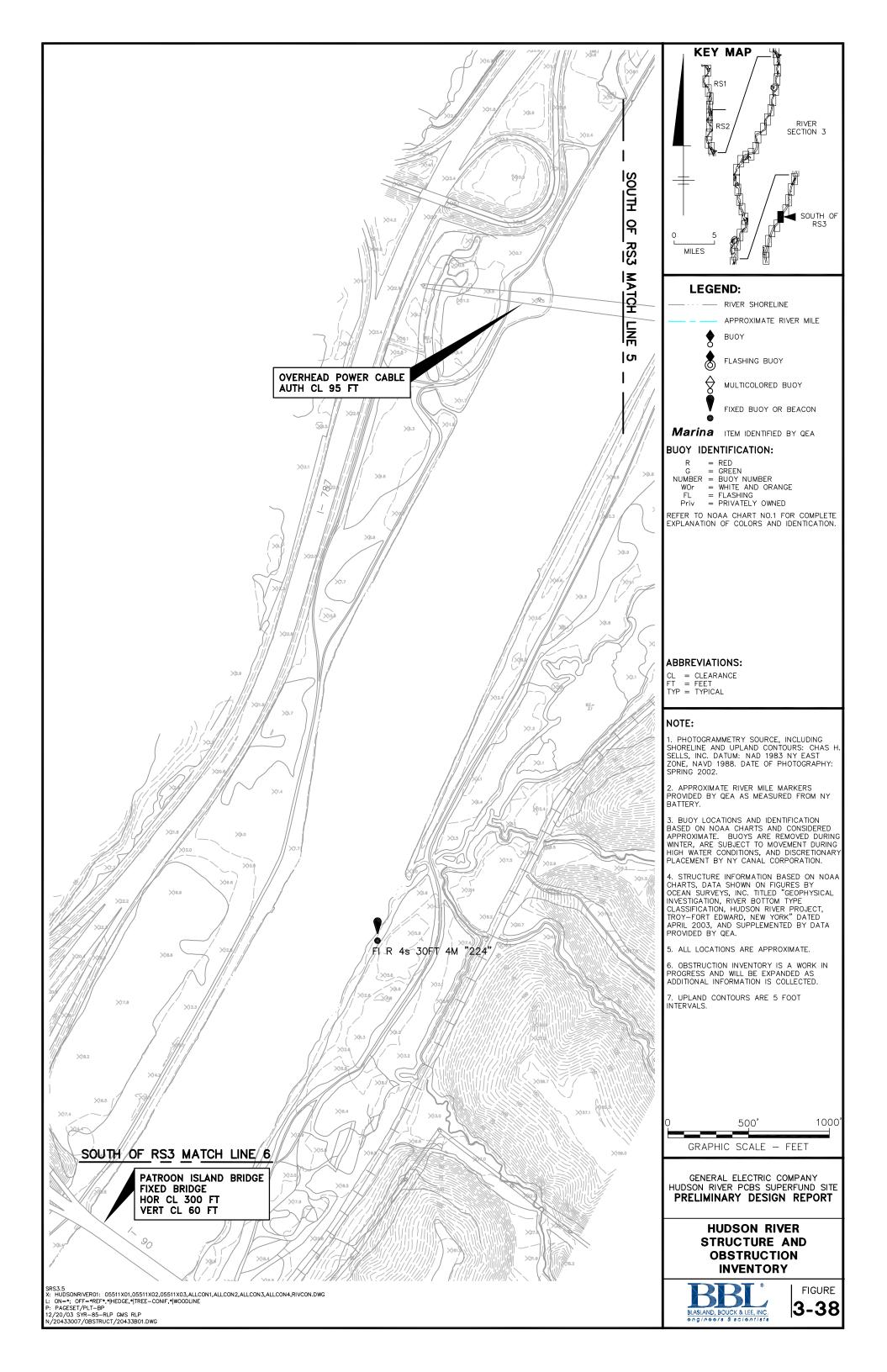


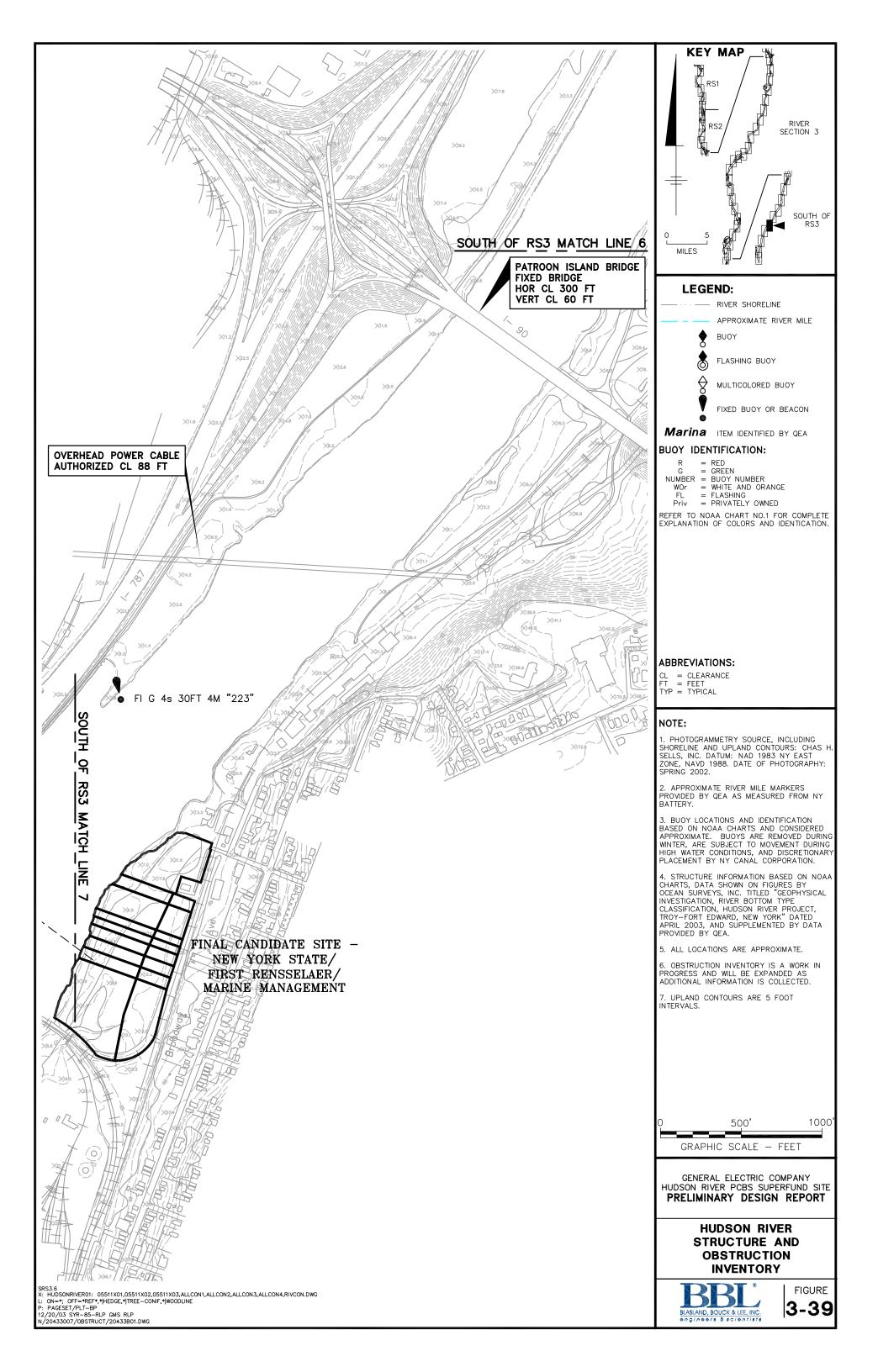


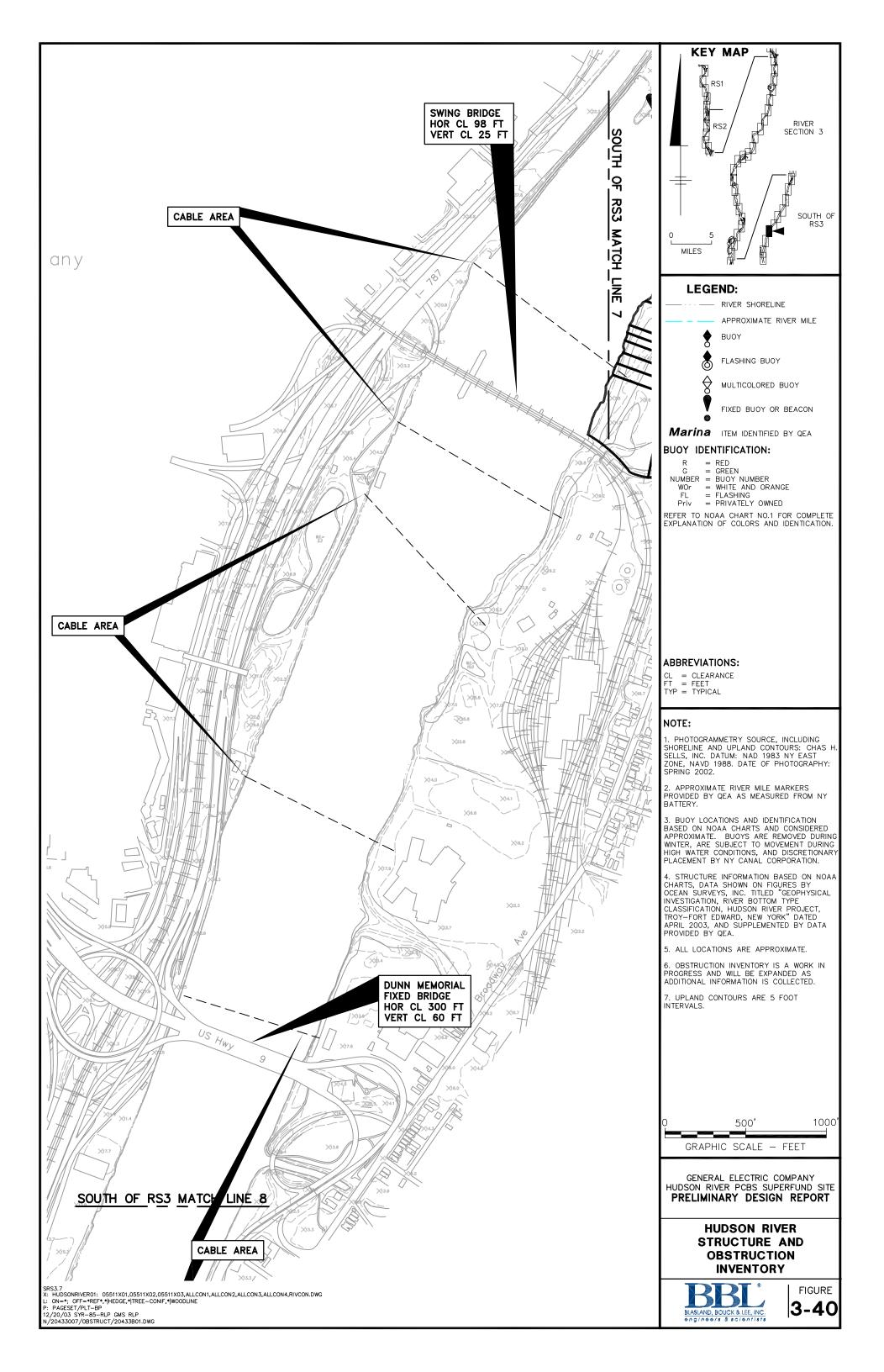


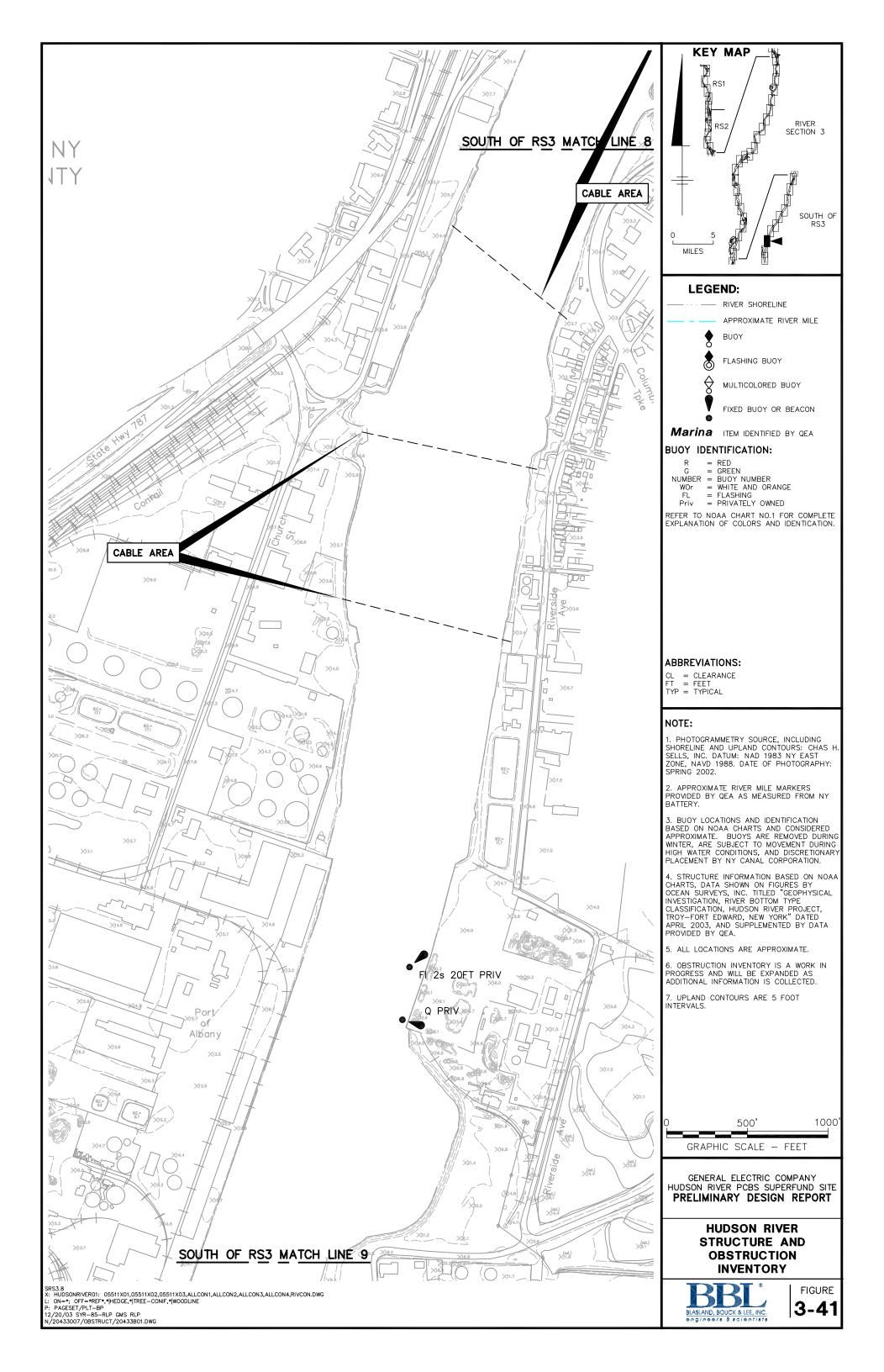


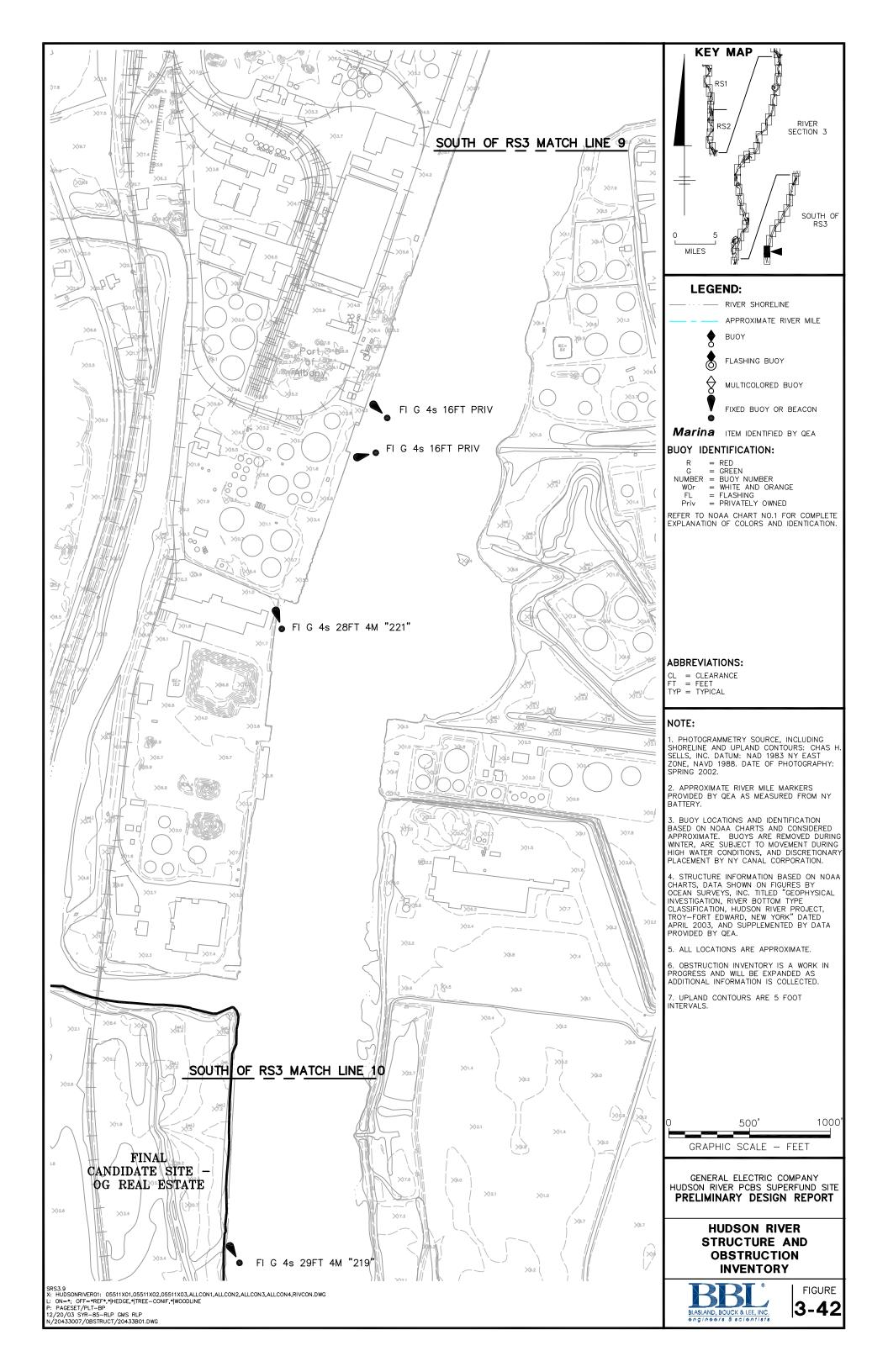


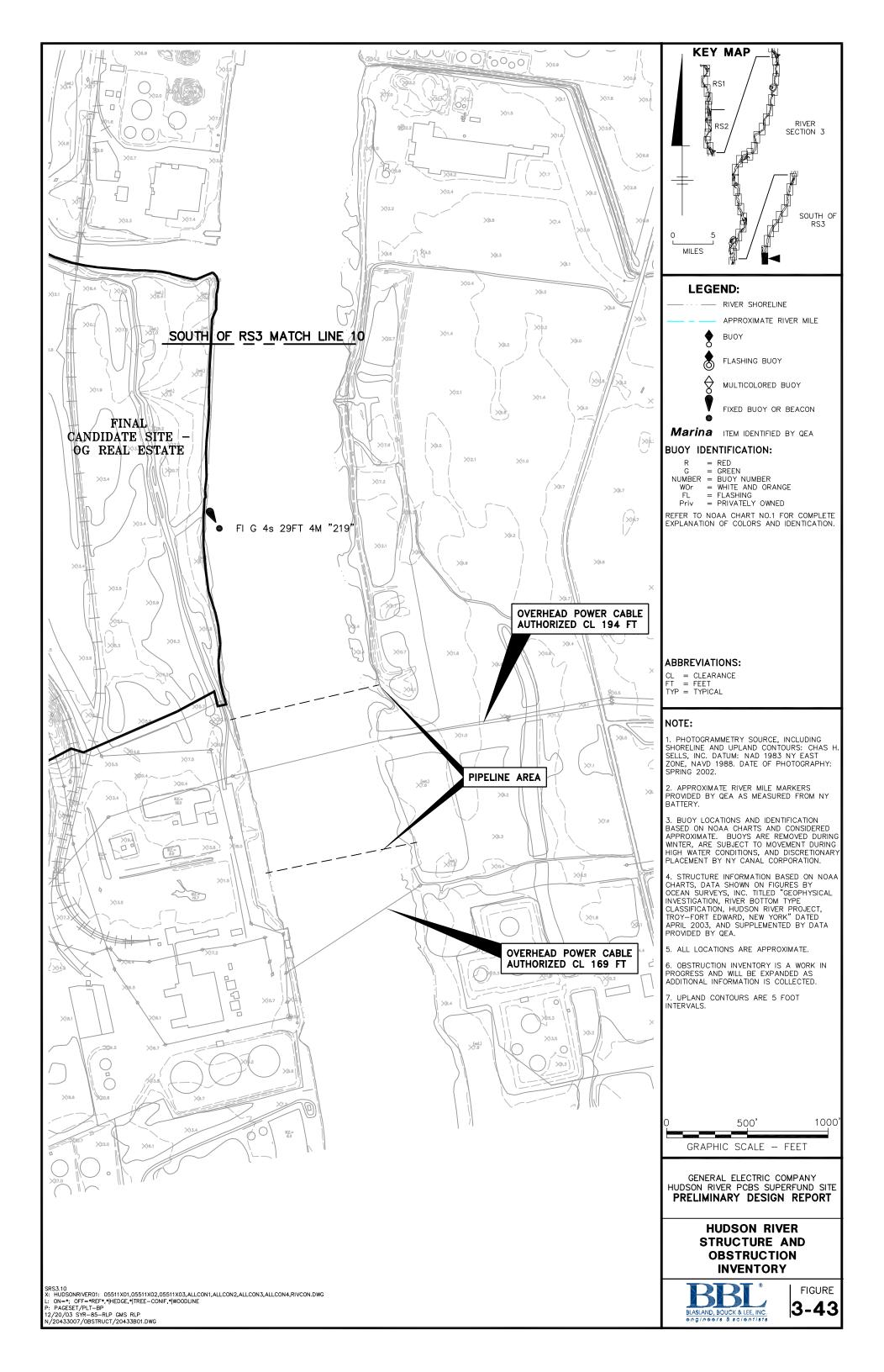


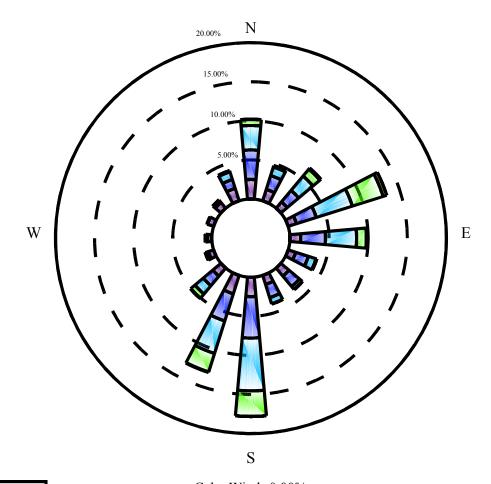












■ >21mph

Calm Winds 0.00%

NOTE:

1. Wind rose based on data from the Albany County Airport for 1984 through 2002.

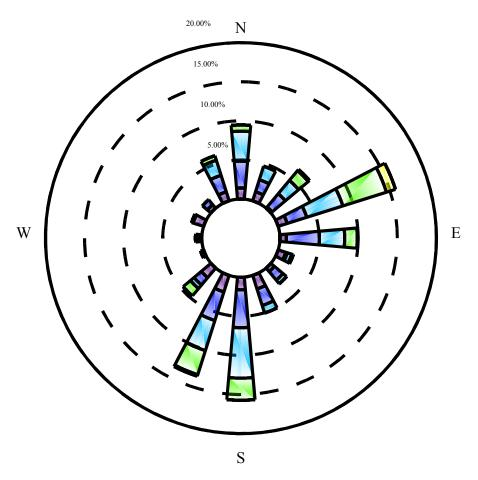
GENERAL ELECTRIC COMPANY HUDSON RIVER PCBS SUPERFUND SITE

PRELIMINARY DESIGN REPORT

WIND ROSE FOR DATA COLLECTED AT ALBANY COUNTY AIRPORT (MAY - NOVEMBER)



FIGURE 3-44



0.1-3mph3-6mph6-10mph10-16mph

16-21mph≥21mph

Calm Winds 0.00%

NOTE:

1. Wind rose based on data from the Albany County Airport for 1984 through 2002.

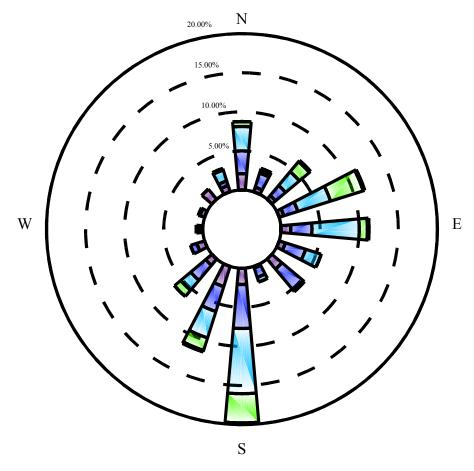
GENERAL ELECTRIC COMPANY HUDSON RIVER PCBS SUPERFUND SITE

PRELIMINARY DESIGN REPORT

WIND ROSE FOR DATA COLLECTED AT ALBANY COUNTY AIRPORT (MAY)



FIGURE **3-45**



Calm Winds 0.00%

NOTE:

1. Wind rose based on data from the Albany County Airport for 1984 through 2002.

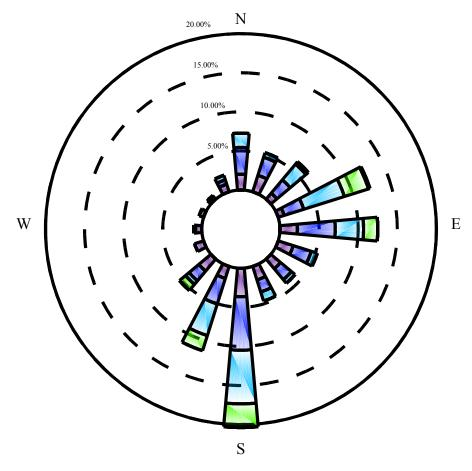
GENERAL ELECTRIC COMPANY HUDSON RIVER PCBS SUPERFUND SITE

PRELIMINARY DESIGN REPORT

WIND ROSE FOR DATA COLLECTED AT ALBANY COUNTY AIRPORT (JUNE)



FIGURE **3-46**



■ >21mph

Calm Winds 0.00%

NOTE:

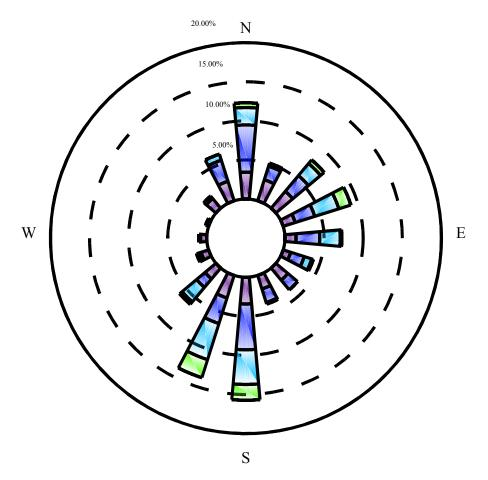
1. Wind rose based on data from the Albany County Airport for 1984 through 2002.

GENERAL ELECTRIC COMPANY HUDSON RIVER PCBS SUPERFUND SITE

PRELIMINARY DESIGN REPORT

WIND ROSE FOR DATA COLLECTED AT ALBANY COUNTY AIRPORT (JULY)





0.1-3mph3-6mph6-10mph

10-16mph16-21mph

■ >21mph

Calm Winds 0.00%

NOTE:

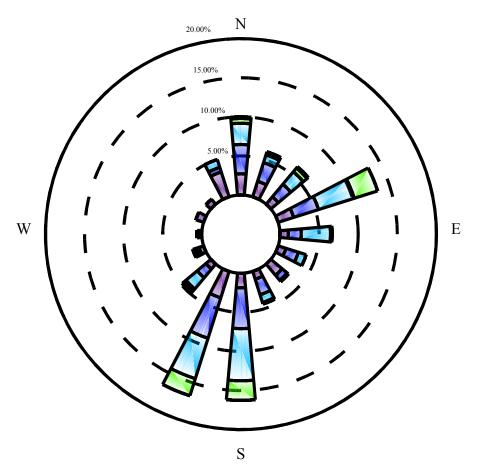
1. Wind rose based on data from the Albany County Airport for 1984 through 2002.

GENERAL ELECTRIC COMPANY HUDSON RIVER PCBS SUPERFUND SITE

PRELIMINARY DESIGN REPORT

WIND ROSE FOR DATA COLLECTED AT ALBANY COUNTY AIRPORT (AUGUST)





h

■ 0.1-3mph

3-6mph6-10mph

■ 10-16mph

■ 16-21mph

■ >21mph

Calm Winds 0.00%

NOTE:

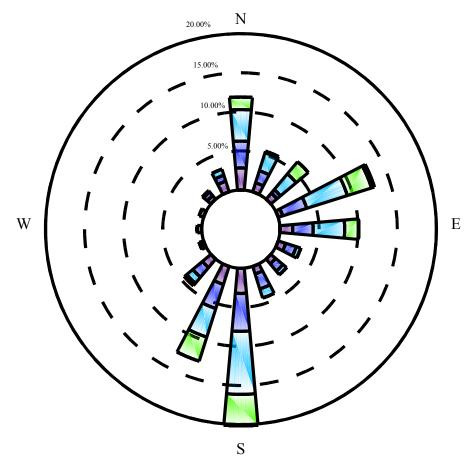
1. Wind rose based on data from the Albany County Airport for 1984 through 2002.

GENERAL ELECTRIC COMPANY HUDSON RIVER PCBS SUPERFUND SITE

PRELIMINARY DESIGN REPORT

WIND ROSE FOR DATA COLLECTED AT ALBANY COUNTY AIRPORT (SEPTEMBER)





■ >21mph

Calm Winds 0.00%

NOTE:

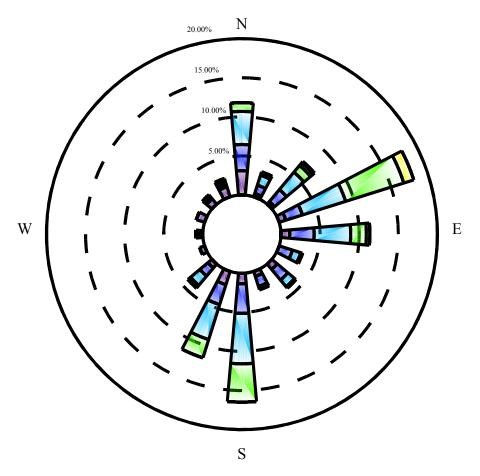
1. Wind rose based on data from the Albany County Airport for 1984 through 2002.

GENERAL ELECTRIC COMPANY HUDSON RIVER PCBS SUPERFUND SITE

PRELIMINARY DESIGN REPORT

WIND ROSE FOR DATA COLLECTED AT ALBANY COUNTY AIRPORT (OCTOBER)





■ >21mph

Calm Winds 0.00%

NOTE:

1. Wind rose based on data from the Albany County Airport for 1984 through 2002.

GENERAL ELECTRIC COMPANY HUDSON RIVER PCBS SUPERFUND SITE

PRELIMINARY DESIGN REPORT

WIND ROSE FOR DATA COLLECTED AT ALBANY COUNTY AIRPORT (NOVEMBER)

