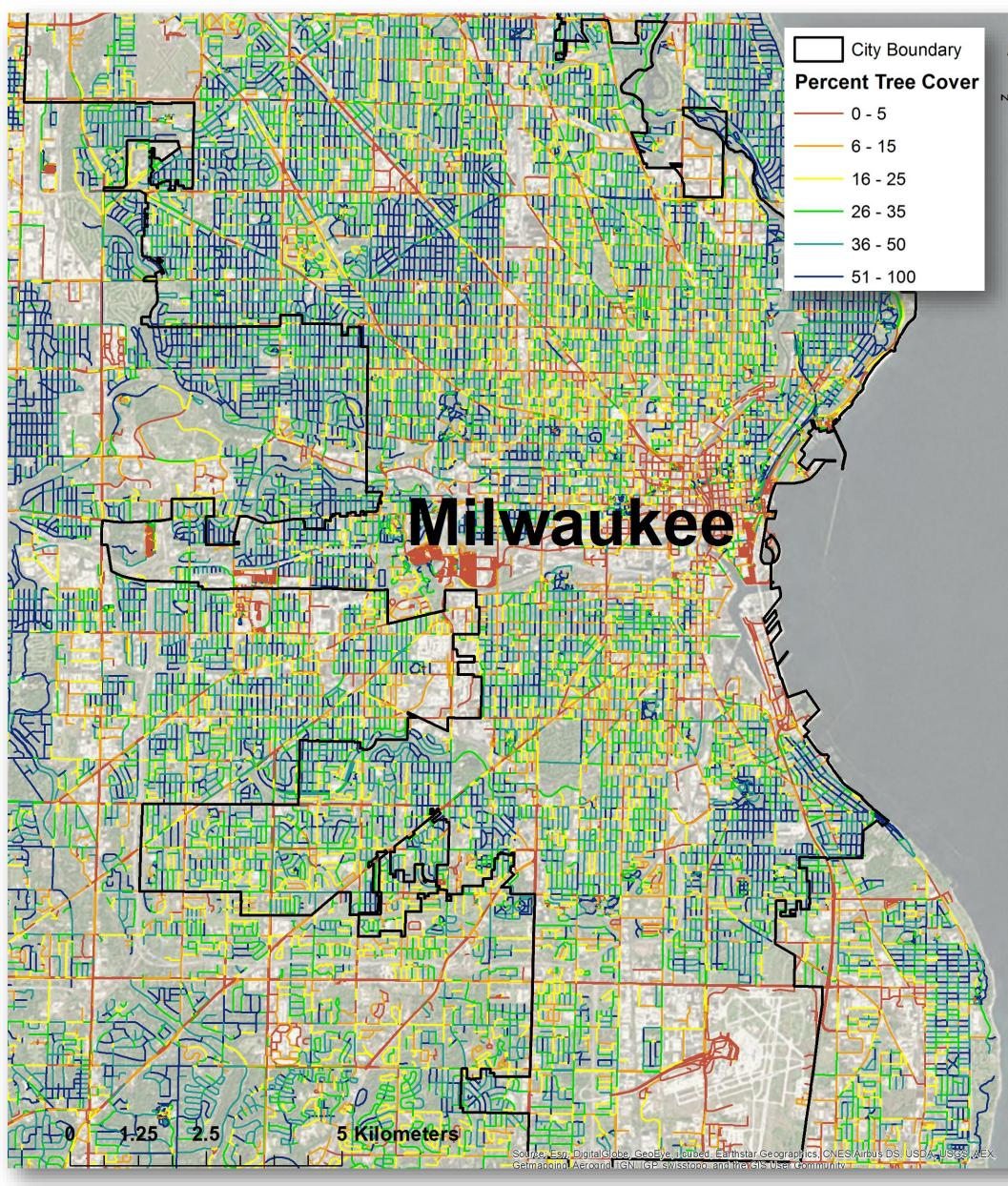
www.epa.gov

Neighborhood Indicators of Walkability using EnviroAtlas Fine-Scale Land Cover

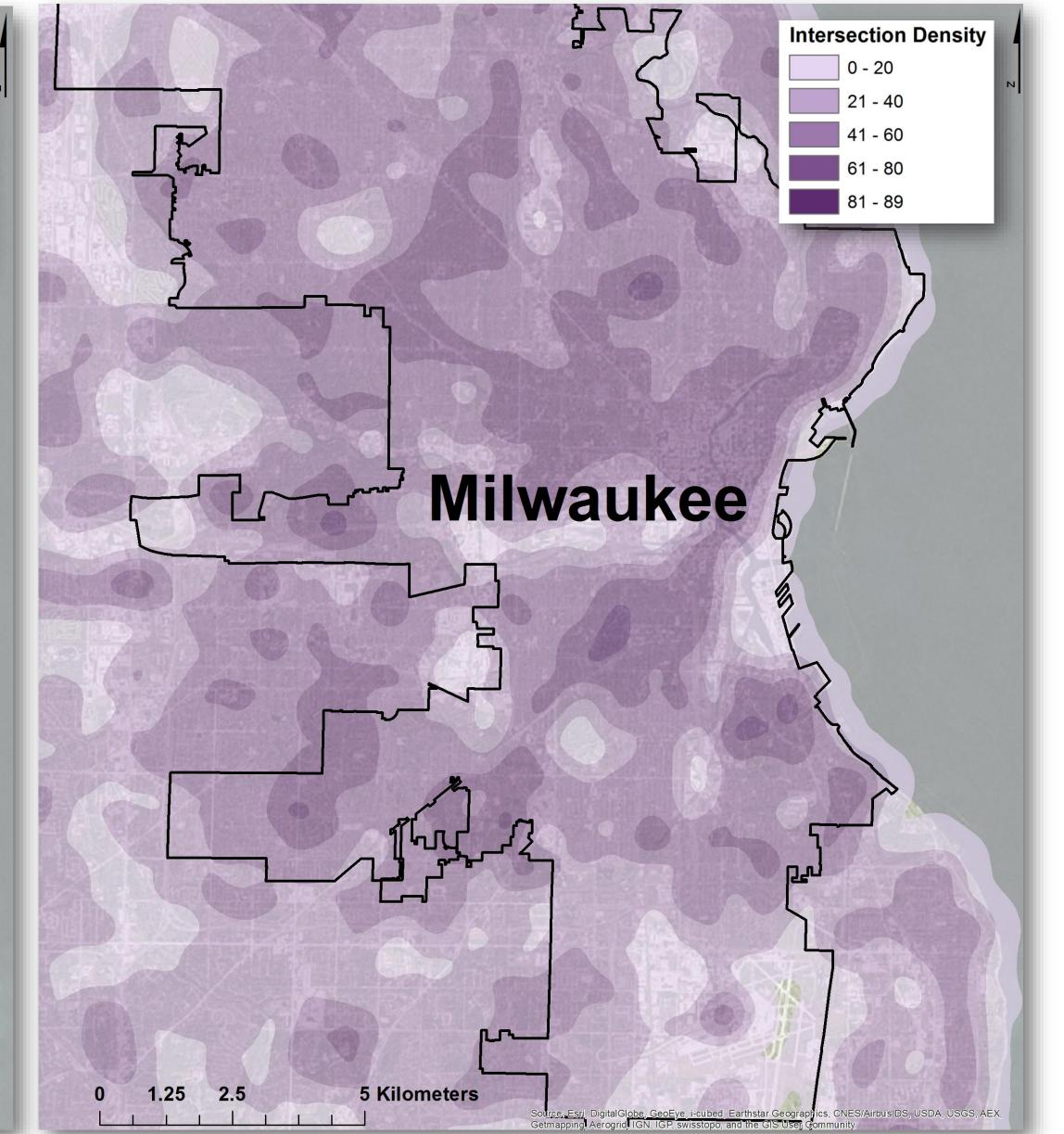
Leah Yngve¹, Laura Jackson²

¹ASPPH/EPA Environmental Health Fellowship – Hosted by US EPA Office of Research and Development, Research Triangle Park, NC, USA; ² US EPA Office of Research and Development, Research Triangle Park, NC, USA

Street trees improve the walking environment by reducing heat and ultraviolet exposure, and enhancing aesthetics. These services can lead to healthier outdoor exercise and promote social engagement, resulting in better health and well-being.

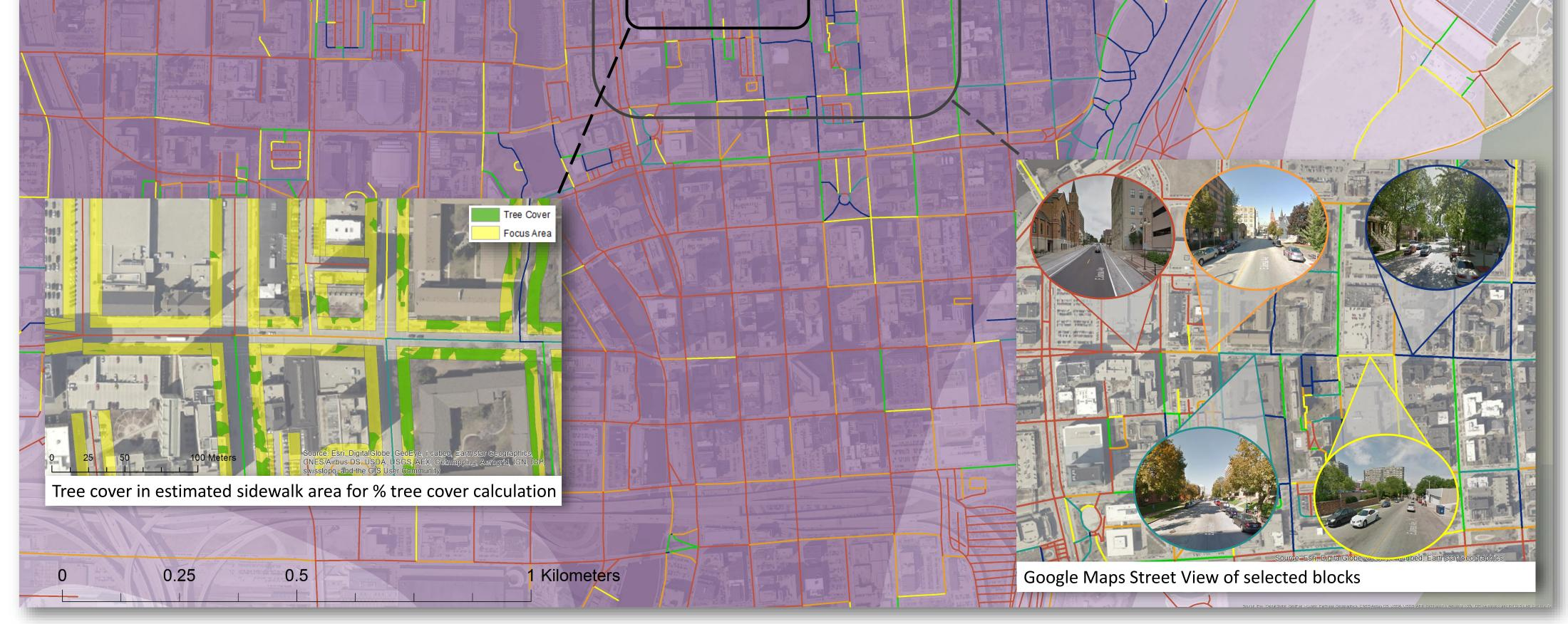


Intersection density has consistently been identified as a strong predictor of walking for transportation. This kernel density heat map of road intersections estimates where green infrastructure may improve conditions for active transportation.



Downtown Milwaukee

Downtown Milwaukee has a high intersection density, indicating pedestrian connectivity to destinations. However, street trees are not evenly distributed across this area.



Data Sources: NavTEQ Streets 2011, U.S. EPA EnviroAtlas 1-meter land cover classifications, Esri Aerial Imagery, Google Maps Street View Software: ArcGIS 10.2.2

U.S. Environmental Protection Agency Office of Research and Development

This work was supported by Cooperative Agreement Number X3-83555301 from the U.S. Environmental Protection Agency and the Association of Schools and Programs of Public Health. The findings and conclusions of this poster do not necessarily represent the official views of EPA or ASPPH.

