

Note: this document may contain some elements that are not fully accessible to users with disabilities. If you need assistance accessing any information in this document, please contact ORD\_Webmaster@epa.gov.

# GEOPHYSICAL CHARACTERIZATION AND BOREHOLE GEOPHYSICAL TOOLS TO AID MONITOR WELL PLACEMENT AND COMPLETION

Ron Sloto U.S. Geological Survey Pennsylvania Water Science Center

- Borehole geophysics is the collection of geologic and hydrologic information in wells by lowering and raising probes on a wire
- Much more can be learned by the analysis of a suite of geophysical logs as a group than by the analysis of the same logs individually

### GEOHYDROLOGIC CHARACTERIZATION

- Fractures and water-bearing zones (location and orientation)
- Structural features
- Lithology and lithologic contacts
- Aquifer hydraulic characteristics
- Groundwater flow system
- Hydraulic head differences
- Well construction

### **BOREHOLE GEOPHYSICS**

- For new monitor wells
  - Proper location to set well screen
  - Aquifer characteristics
  - Hydraulic connections between monitor wells

### **BOREHOLE GEOPHYSICS**

- For existing (domestic) wells
  - Well construction characteristics (depth, casing length, water-bearing zones)
  - Aquifer hydraulic characteristics
  - Water quality



## **BOREHOLE GEOPHYSICS STANDARD LOG SUITE**

- Caliper
- Natural gamma
- Single-point electric
- Fluid resistivity
- Fluid temperature
- Flowmeter
- Television
- Acoustic televiewer

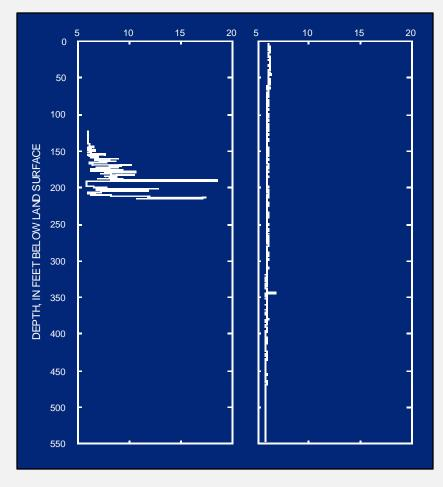


#### USGS Pennsylvania Water Science Center Logger

# **CALIPER LOG**

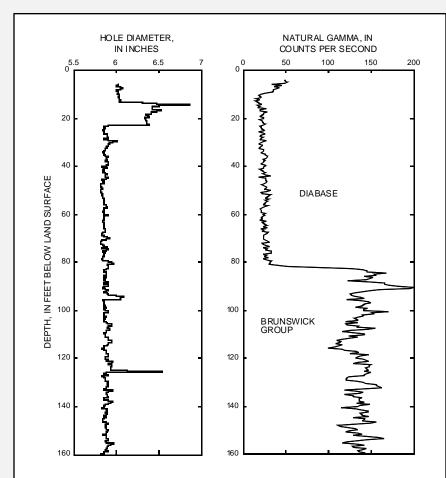
#### Provides a continuous record of average borehole diameter

Used to identify fractures, water-bearing openings, and changes in lithology



### **GAMMA LOG**

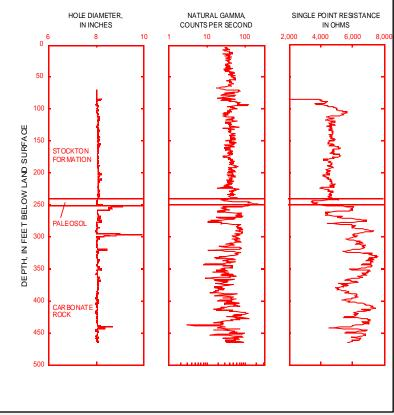
**Records the natural**gamma radiation emitted from rocks penetrated by the borehole. The gamma log often is used to define lithology and correlate geologic units between boreholes.



Caliper and natural-gamma logs of well BK-2202, Bridgetown Township, northern Bucks County.

### SINGLE-POINT RESISTANCE ELECTRIC LOG

**Electrical resistance** increases with grain size and decreases with borehole diameter, density of water-bearing fractures, and increasing dissolved-solids concentration of borehole fluid



#### **FLUID TEMPERATURE LOG**

Provides a continuous record of the temperature of the fluid in the borehole.

### FLUID RESISTIVITY LOG

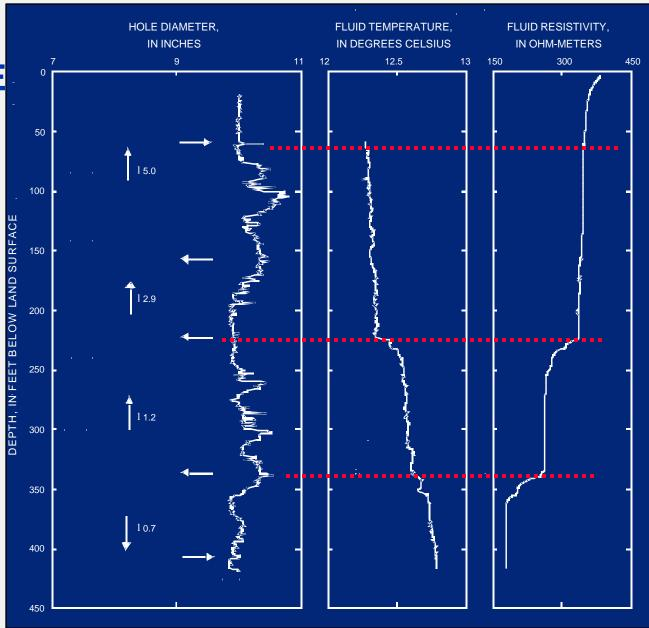
Measures the electrical resistance (fluid conductivity) of fluid in the borehole. Logs reflect changes in the dissolved-solids concentration of the borehole fluid.



#### FLUID TEMPERATURE AND FLUID RESISTIVITY LOGS

Where would you set the screen?






WELL BK-1845, WARMINSTER TOWNSHIP, BUCKS COUNTY

## **HEATPULSE FLOWMETER**

- Measures rate and direction of borehole flow under static conditions
- Measures contribution of individual fractures under pumping conditions
- Differences in hydraulic head

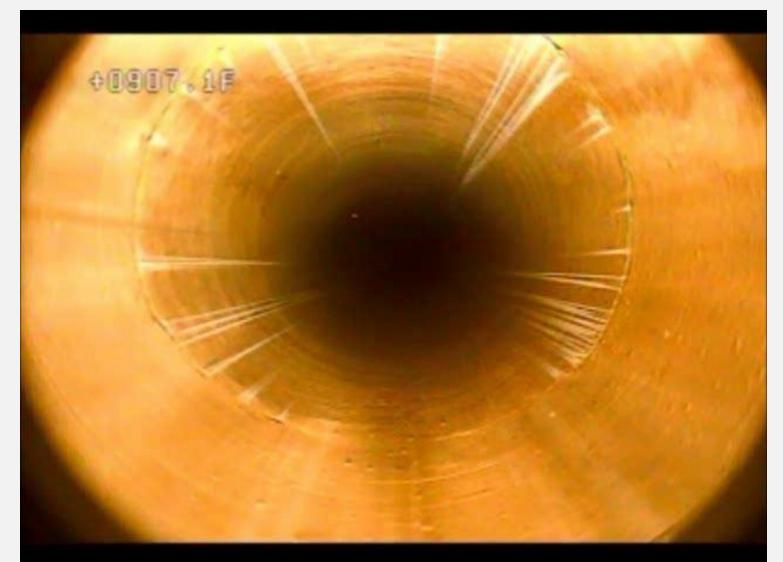


- Delineates transmissive fractures
- Defines relative vertical hydraulic gradients



#### VERTICAL FRACTURE IN WELL AT 138 FEET BELOW TOP OF CASING

### **BOREHOLE TELEVISION Corehole in Marcellus Shale Play**

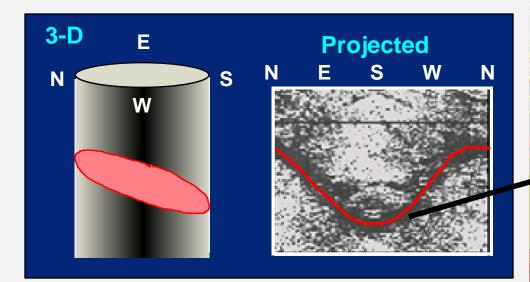



The acoustic borehole televiewer log is a magnetically oriented, 360°, photograph-like image of the acoustic reflectivity of the borehole wall. Digital images from the televiewer are recorded by the computer collecting logging data.



# **ACOUSTIC TELEVIEWER**

Televiewer logs indicate the location and strike and dip of fractures and lithologic contacts





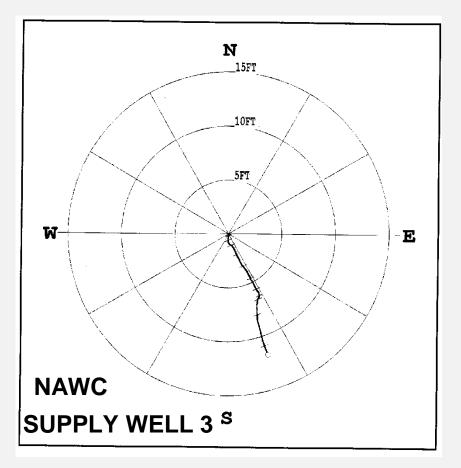
AMPL

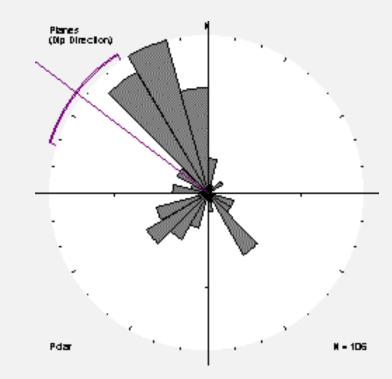
T TIME

PGI

### **BOREHOLE DEVIATION**







## **BOREHOLE FLUID SAMPLER**

- Wireline sampler
- Captures borehole fluid from a discrete depth
- Largest sampler collects up to 1 liter of fluid





### **AQUIFER-ISOLATION (PACKER) TESTS**

- Isolation of individual fractures or fracture zones
- Hydraulic properties with depth (K, specific capacity)
- Hydraulic connections
  - Around borehole
  - To other boreholes
- Discrete-depth water samples



### ANALYSIS OF A SUITE OF BOREHOLE GEOPHYSICAL LOGS

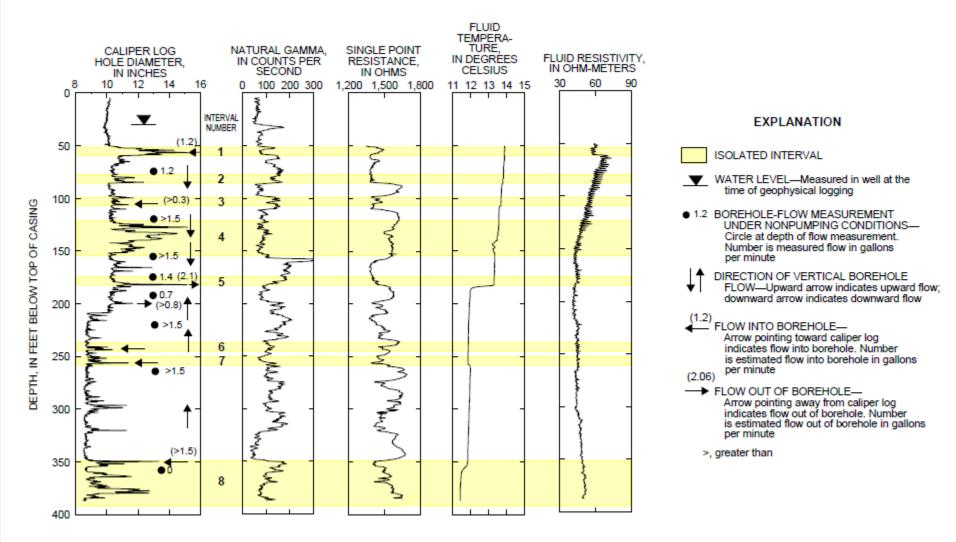


Figure 4. Borehole geophysical logs for supply well 1 (MG–209), Willow Grove Naval Air Station/Joint Reserve Base, Horsham Township, Montgomery County, Pennsylvania.